Direction

Direct City of Bellevue staff to prepare a letter for the mayor's signature on behalf of the Council in support of King County Metro's RapidRide K Line draft Locally Preferred Alternative.



RAPIDRIDE

RapidRide K Line Update Bellevue City Council March 25, 2025

Ryan Whitney, RapidRide Lead, K Line Lluvia Ellison-Morales, Sr. Community Engagement Planner Amanda Pleasant-Brown, Government Relations Jurisdictional Lead



Presentation Outline



- Why Invest in RapidRide?
- Project Schedule
- February Recap
- Phase 3 Engagement
- Project Vision Summary
- NE 10th Street BAT Lanes
- Letter of Support Request
- Next Steps

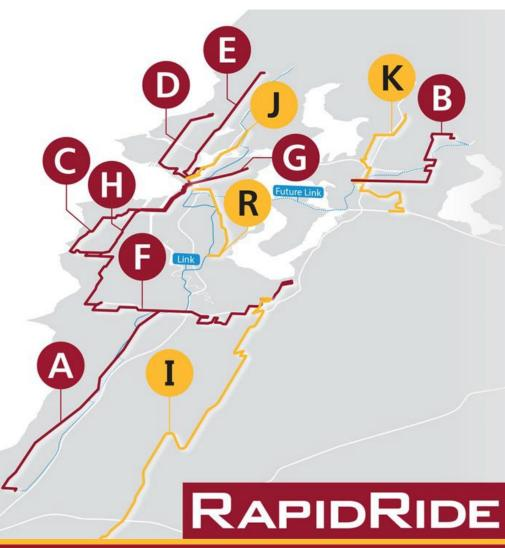


Why Invest in RapidRide?



RapidRide K Line will provide key transit connections for East King County:

- 16-mile route
- 35 Station Pairs
- Frequent Service (10-15 minute)
- Regional Transit Connections
- Connects Major Activity Centers
- Eligible for Federal Funding
- B Line Average Weekday
 Boardings 4,500+ in 2025

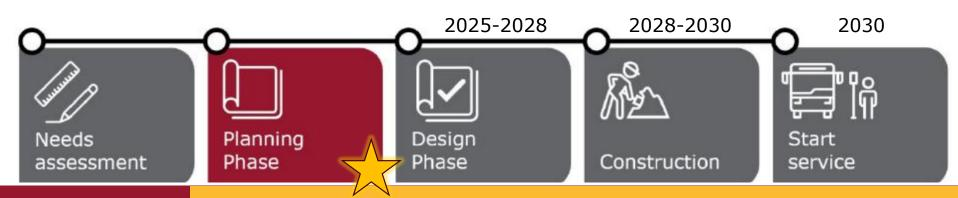




Project Schedule



- March: Request Letter of Support from Bellevue Council
 - Kirkland Provided Letter of Support on 3/18
- June: Project Vision Adopted by King County Council
- August: Submit Small Starts Grant Application
- Fall 2025: Preliminary Design Begins
 - NEPA Approval Expected Spring 2026/Summer 2026



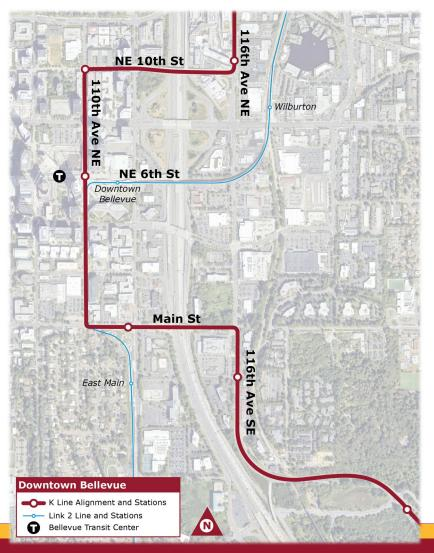


February Recap



Presented to Bellevue Council on 2/11

- Speed & Reliability and Access to Transit Improvements
- Transit Travel Time Savings and Person Throughput
- Impacts to General Purpose Traffic





RAPIDRIDE

Phase 3 Engagement: Sharing the Locally Preferred Alternative



Community Engagement Working together over time

We are here

Needs Assessment

Needs assessment Phase 1: Fall 2019

 Gather input to determine route and inform concepts



Preferred concept Phase 2: Summer 2024

- Routing choices in downtown Bellevue
- Station location in main areas
- Areas of focus to improve path and walkways for transit, bike or pedestrians

Final concept Phase 3: Winter 2025

- Get comments on the vision and feedback on ways to improve the project
- Confirm project meets community values



 Coming next



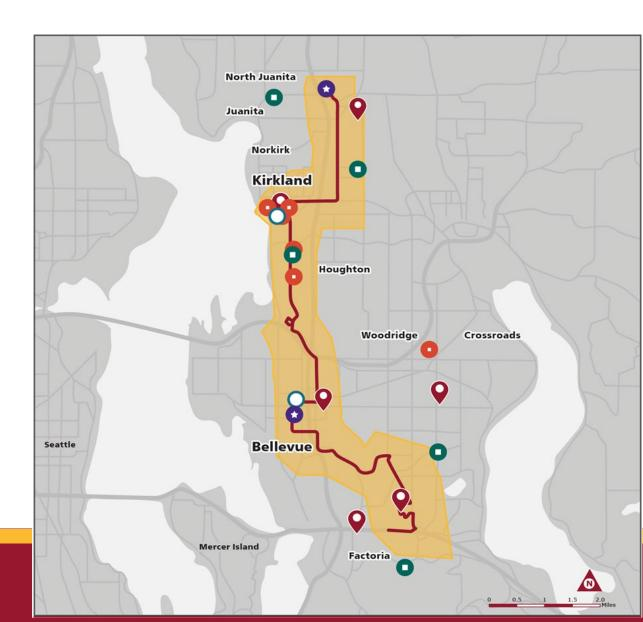
Connecting Across Communities

January 16 – February 13 (4 weeks)





Total community engagement activities: 35







Virtual Briefings

Wright Runstad & Company (Spring District), Deloitte and Meta

Amazon

Bellevue Chamber of Commerce

Bellevue Downtown Association – employers only

Bellevue Downtown Association – property owners

Eastside Easy Rider Association / Hopelink

Kirkland Business Community

Norkirk Neighborhood Association

Juanita Neighborhood Association



People we engaged





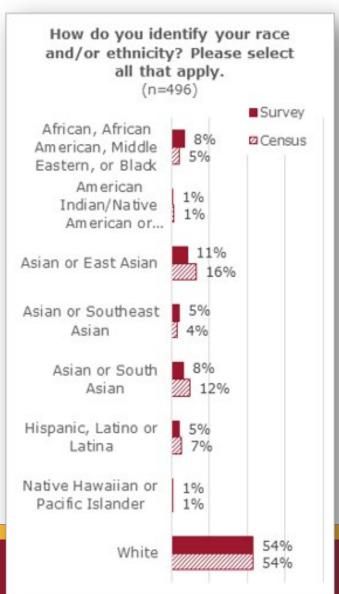


People we engaged

Metro used several outreach strategies to ensure this survey reached a representative sample of the local community and are pleased to report a response that very closely matched area demographics in the following areas:

- Race
- Age
- People with disabilities
- Houshold income

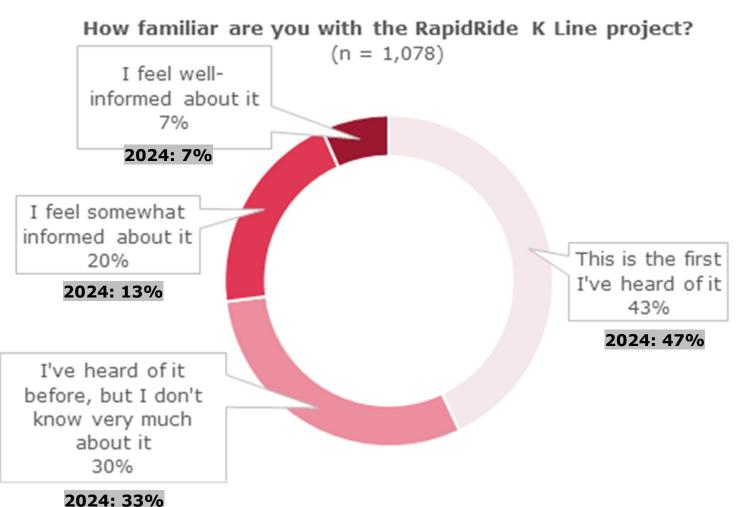






Project awareness

13



What we heard - Themes

Community priorities

- More transit service
- Prioritize fast, reliable public transit

Access to transit

- No major concerns
- Support access to transit improvement areas



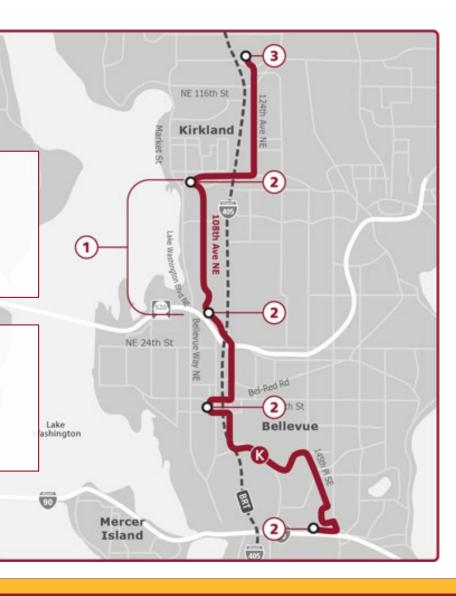
What we heard

Routing and Station Locations

- (1) Routing along 108th (in Kirkland)
- 2 Prioritizing transit centers and park & rides
- Property impacts

Service Coverage and Connections

- Existing routes
- 3 Expand service area
- Direct access to seattle





RAPIDRIDE

Revising the Locally Preferred Alternative



Project Vision Summary



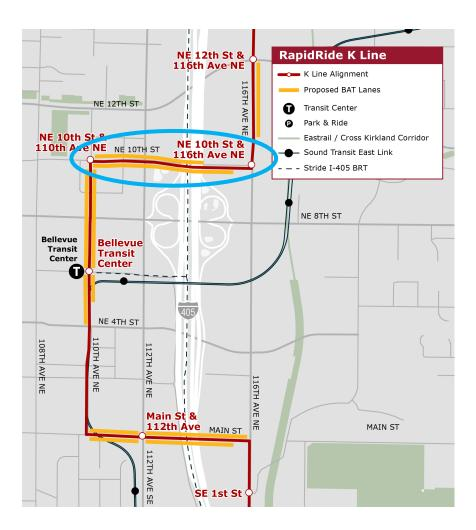
The Locally Preferred Alternative includes the following project recommendations:

- 35 Passenger Facilities (Station Pairs)
- 11 Access to Transit Investment Areas
 - Sidewalks, Bike Lanes, Enhanced Crossings
- 20 Speed & Reliability Projects
 - BAT Lanes, Queue Jumps, Transit Signal Priority



NE 10th Street BAT Lanes





 Based on feedback from the Council, community, and Bellevue staff, Metro removed the NE 10th Street BAT Lanes

 Revised Transit Travel Time Savings of 45.7 Minutes (PM Peak, Year 2035)

NE 10th Street BAT Lanes



Impacts of removing NE 10th Street BAT Lanes:

- Fully mitigates increase to eastbound general purpose travel time on NE 8th Street and NE 12th Street
- The NE 8th Street/116th Ave NE intersection meets intersection vehicle performance target in 2044
- Transit Travel Time Savings: 24% (45.7 minutes)
 - Metro Target for RapidRide Investment is 15% 30%



Letter of Support Request



Adoption of the LPA achieves several project milestones:

- Confirms the RapidRide K
 Line Route and General
 Station Locations
- Allows Metro to apply for Initial Small Starts Rating (Grant Funding Pipeline)
- Allows Metro to Begin Preliminary Design Work



Next Steps



- May 2025: Metro to transmit LPA + Alignment
 Ordinance Package to King County Council for Adoption
- August 2025: Metro to Prepare Small Starts Grant
 Application package for FTA submittal
- Fall 2025: Begin Preliminary Design Activities for RapidRide K Line





RAPIDRIDE

Thank You

Ryan Whitney, RapidRide Lead, K Line Lluvia Ellison-Morales, Sr. Community Engagement Planner Amanda Pleasant-Brown, Government Relations Jurisdictional Lead



Direction

Direct City of Bellevue staff to prepare a letter for the mayor's signature on behalf of the Council in support of King County Metro's RapidRide K Line draft Locally Preferred Alternative.