

City of Bellevue

Vision Zero Program Activities in 2024 and 2025

Chris Long, Assistant Director, Mobility Operations Franz Loewenherz, Mobility Planning and Solutions Manager Daniel Lai, Smart Mobility Manager Transportation

April 1, 2025

Information

Road safety trends and Safe System activities supporting Council's Vision Zero goal of eliminating traffic deaths and serious injury collisions on Bellevue streets by 2030 – For Information Only





Vision Zero Policies, Plans, and Programs

2024 Safe System Activities

2025 Safe System Activities

2025 Community Outreach Activities

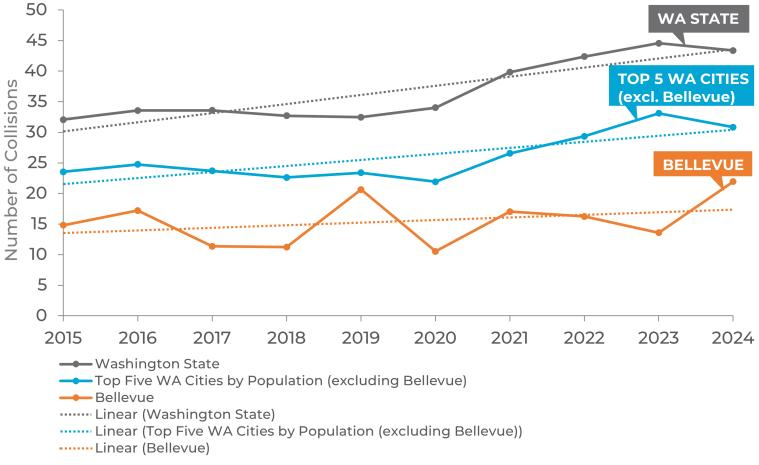
Fatal and Serious Injury Crashes



Source: Preliminary WSDOT Fatal and Serious Injury Collision Data (2015-2024)

Fatal and Serious Injury Crashes

Fatal and Serious Injury Collisions by 100,000 Population, 2015-2024




Source: Preliminary WSDOT Fatal and Serious Injury Collision Data (2015-2024)

Vision Zero Policies, Plans, and Programs

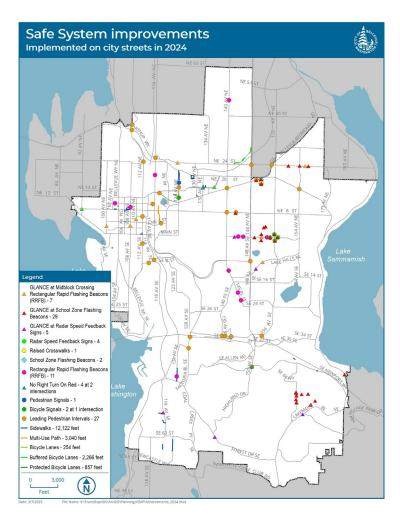


2024 Activities



- Secured \$15.7M in federal (SMART) and state (HSIP) grant funding to support safe transportation projects
- City Council approved 20 MPH speed limits on local streets citywide
- City Council approved new Vision Zero funding in CIP through increased budget for Rapid Build program & new SRTS & Arterial Sidewalk Programs

Physical Infrastructure, 2024



- 2.3 miles of sidewalks, .58 miles of multi-use paths, and .64 miles of bike facilities
- 25+ road safety projects including lighting, RRFBs, radar feedback signs, etc
- 30+ signal operation changes including LPIs, no RTOR, etc
- 31% of the 348 RSA candidate improvements completed

Digital Infrastructure, 2024

Real-Time Traffic Signal Safety Interventions (RTSSI) Project

Strengthening Mobility and Revolutionizing Transp (SMART) Stage 1 Planning and Prototyping

GRANT APPLICATION (DOT-SMART-FY23-01)



October 10, 2023 Submitted by:

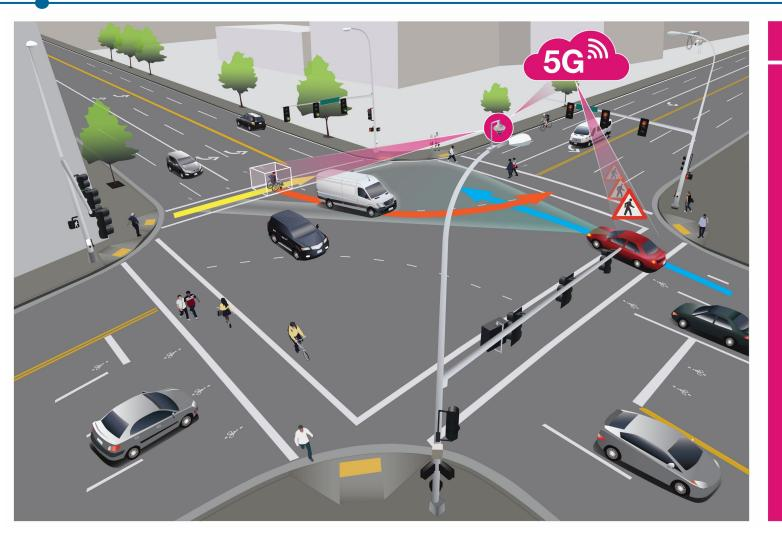
In Partnership with

- Tested LiDAR sensor tech at signalized intersections to improve crosswalk safety with Amazon Web Services & others
- Installed new connected vehicles technology at 47 slow zone, school zone, and mid-block crosswalk locations with T-Mobile & others
- Launched next gen Transit Signal Priority in partnership with King County Metro

Pilot: Intersection Safety



Pilot: Driver Alerts



C-V2X

Cellular-Vehicle-to-Everything (C-V2X) technology enables critical safety alerts and enhanced situational awareness between drivers and the surrounding environment.

V2P Vehicle-to-pedestrian

â **k**

V2V Vehicle-to-vehicle


V2I Vehicle-to-infrastructure

â +

V2N Vehicle-to-network



2025 Activities



- Test signal technology for real-time safety interventions (SMART & SS4A)
- Assess existing automated speed enforcement camera program to inform potential expansion (SS4A)
- Evaluate 30+ MPH arterial roadways to determine recommended target speeds (SS4A)
- Conduct two RSAs that include video analytics data collection (SS4A & WSDOT)

Automated Speed Enforcement



RCW 46.63.210-.260 (updates to local programs)


- 1. Expands enforcement locations and number of cameras allowed
- 2. Broadens authority to administer infractions
- 3. Equity analysis required to determine locations

Extensive public outreach and BPD coordination beginning May 2025

Future Council actions (2026)

- Code changes
- Camera location approval
- Contract approval

Upcoming Community Outreach Activities



March - May

Micromobility Code Change



Arterial speed management

Arterial speed management + automated enforcement webpage

June

Road Safety Audit (Downtown)



164th Avenue NE Safe Streets Corridor Study

Arterial speed management
+ automated enforcement
tabling events

Information

Road safety trends and Safe System activities supporting Council's Vision Zero goal of eliminating traffic deaths and serious injury collisions on Bellevue streets by 2030 – For Information Only