

Wilburton Vision Implementation


Janet Shull, *Community Development* Justin Panganiban, *Community Development*

Planning Commission May 24, 2023



Direction

Wilburton Vision Implementation draft Comprehensive Plan Amendments (CPAs) on *Open Space & Natural Systems*



WILBURTON VISION IMPLEMENTATION



DEIS Comment Period April 27 – June 12

Public Meetings

Virtual Meeting 6 to 8 p.m., May 18 In-Person MeetingIn-Person Meeting6 to 8 p.m., May 236 to 8 p.m., June 1CrossroadsBellevue City HallCommunity CenterState 1

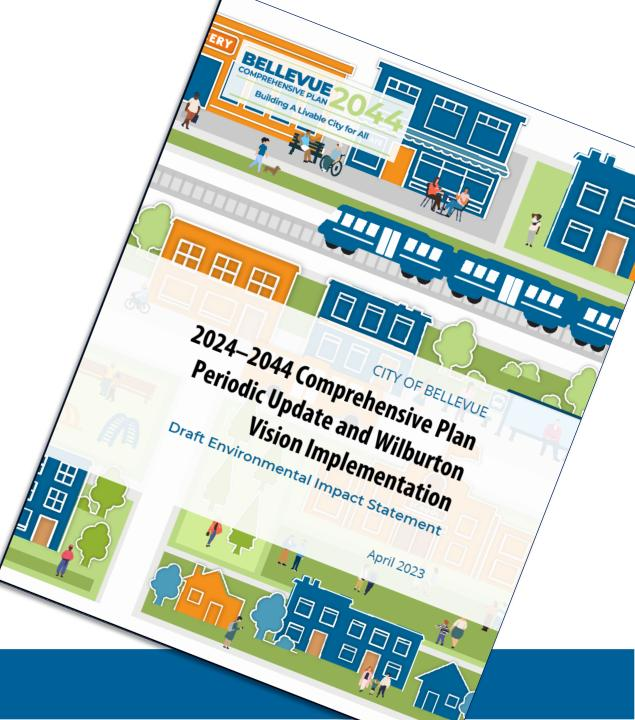
Online

Submit via online form https://bellevuewa.gov/2044-environmental-review

By Mail

City of Bellevue Development Services Department Attn: Reilly Pittman 450 110th Ave NE Bellevue, WA 98004

By Email CompPlan2044EIS@bellevuewa.gov







- 1. Recap of Previous Direction
- 2. Overview of Focus Areas + Policy Road Map
- 3. Comprehensive Plan Amendments: *Open Space & Natural Systems*



WILBURTON VISION IMPLEMENTATION



2018 Preferred Alternative & 2022 Council Direction

Per Council direction on 4/25/22, using 2018 vision and preferred alternative as the baseline for implementation work through CPA and LUCA



Wilburton Commercial Area Study (2018)



Planning Commission Direction (3/22)

Staff received direction to proceed with developing draft policies with the following feedback, which includes:

- Flexibility in the framing of policies and land uses to anticipate future changes;
- Evaluation of tradeoffs when prioritizing policy guidance with competing policy goals;
- Emphasis on multimodal accessibility and safety; and
- Balance between development and open space goals

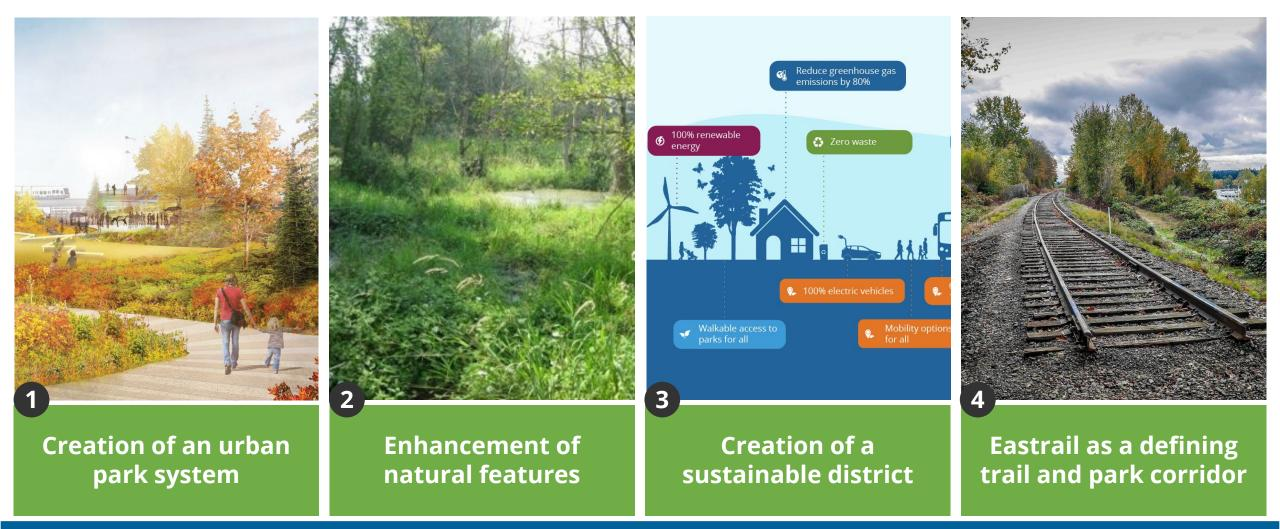


Focus Areas + Policy Road Map



| | May 24, 2023 | July 12, 2023 | July 26, 2023 |
|---------------|--|--|---|
| Policy Focus | Open Space & Natural Systems | Cultural & Community Connections | Land Use & Urban Form |
| Policy Topics | Environment Parks, Recreation, and Open Space Eastrail | Economic Development Arts & Culture Transportation Urban Design | Land Use Housing Urban Design Implementation |







Existing Policies

Existing policies do not provide guidance on Cityidentified opportunities or priorities for open space and natural systems

- Wilburton Commercial Area Study (2018)
- Parks and Open Space Plan (2022)
- Environmental Stewardship Plan (2020)
- Watershed Management Plan (ongoing)





Implementation Tools

Tools within the Land Use Code

Land Uses

Site Organization

Density/Dimensional Standards

Design Standards/Guidelines

Landscaping/Trees

Incentives

and others . . .

Tools outside the Land Use Code

Public-Private Partnerships

Other Plans & Programs

Other City Codes

Capital Improvements

Interagency Coordination

Financing Mechanisms

and others . . .







KEY POLICY MOVE Creation of an urban park system

Draft policies support the vision by

- Identifying public and private implementation tools for developing neighborhood parks
- Identifying space for large-scale civic functions and gatherings
- Supporting the ability for streets and private development to connect parks and open spaces
- Reinforcing city priority toward acquiring land for different park uses, environmental stewardship, etc.





KEY POLICY MOVE Creation of an urban park system

Draft policies support the vision by

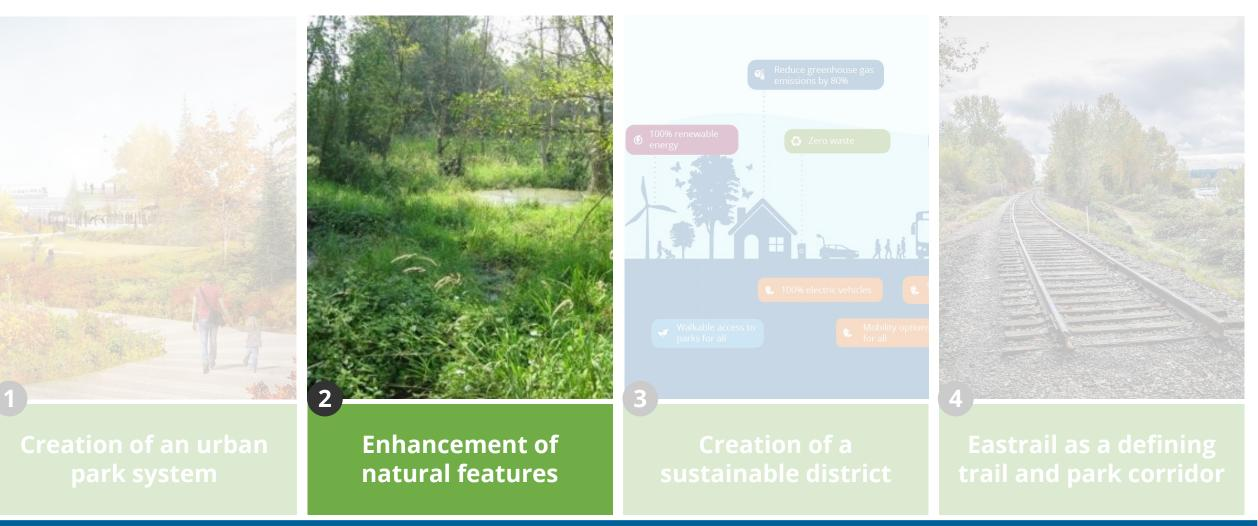
- Identifying public and private implementation tools for developing neighborhood parks
- Identifying space for large-scale civic functions and gatherings
- Supporting the ability for streets and private development to connect parks and open spaces
- Reinforcing city priority toward acquiring land for different park uses, environmental stewardship, etc.

Potential Implementation Tools

- Open space incentives and requirements
- Street design standards
- Pedestrian through-block
 connections
- Public-private partnerships
- Strategic site acquisitions

Land Use Code Tools Non-Land Use Code Tools







KEY POLICY MOVE Enhancement of natural features

Draft policies support the vision by

- Identifying specific natural features within the Wilburton TOD that can be leveraged toward greater public benefit
- Expanding green infrastructure and tree canopy opportunities within the future street network





KEY POLICY MOVE Enhancement of natural features

Draft policies support the vision by

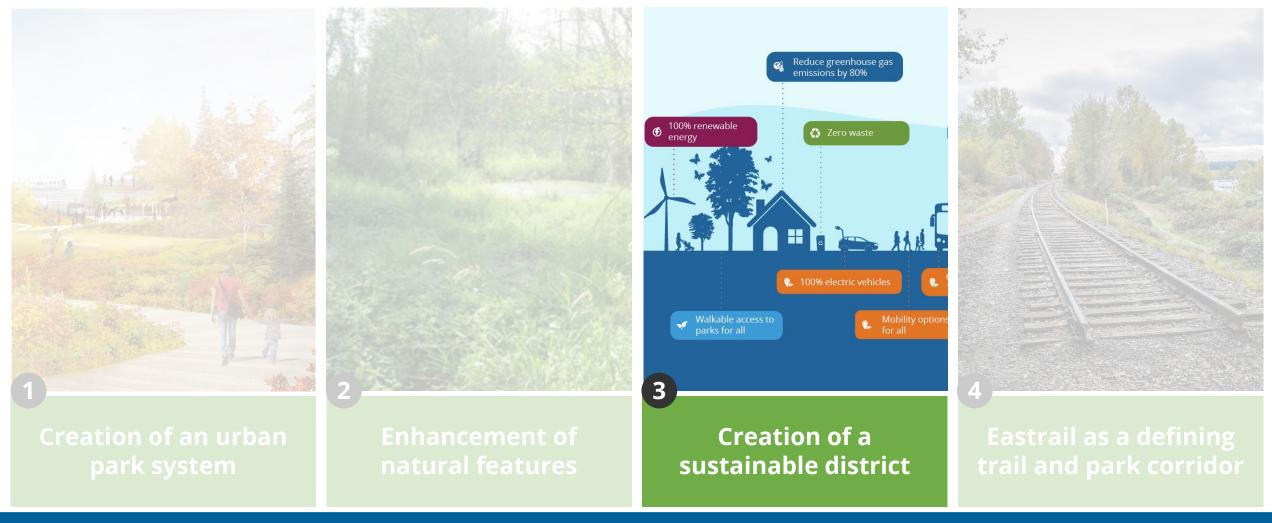
- Identifying specific natural features within the Wilburton TOD that can be leveraged toward greater public benefit
- Expanding green infrastructure and tree canopy opportunities within the future street network

Potential Implementation Tools

- Stream, lake, and wetland enhancement incentives
- Green street improvement incentives
- Design guidelines
- Landscaping
- Capital investments
- Strategic site acquisitions

Land Use Code Tools Non-Land Use Code Tools



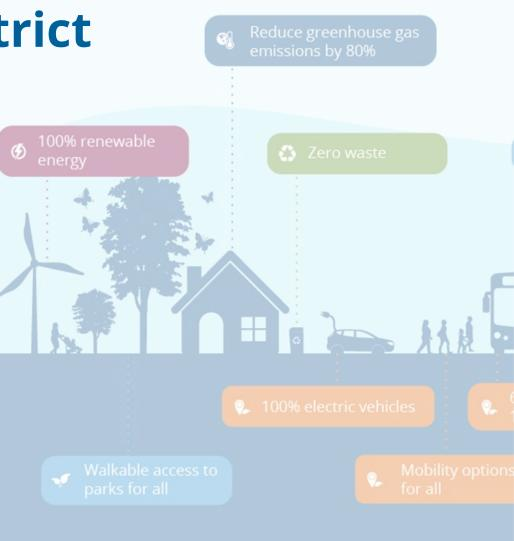




KEY POLICY MOVE Creation of a sustainable district

Draft policies support the vision by

- Advancing city collaboration toward district-wide sustainability goals
- Identifying and supporting sustainable district components and partnerships





KEY POLICY MOVE Creation of a sustainable district

Draft policies support the vision by

- Advancing city collaboration toward district-wide sustainability goals
- Identifying and supporting sustainable district components and partnerships

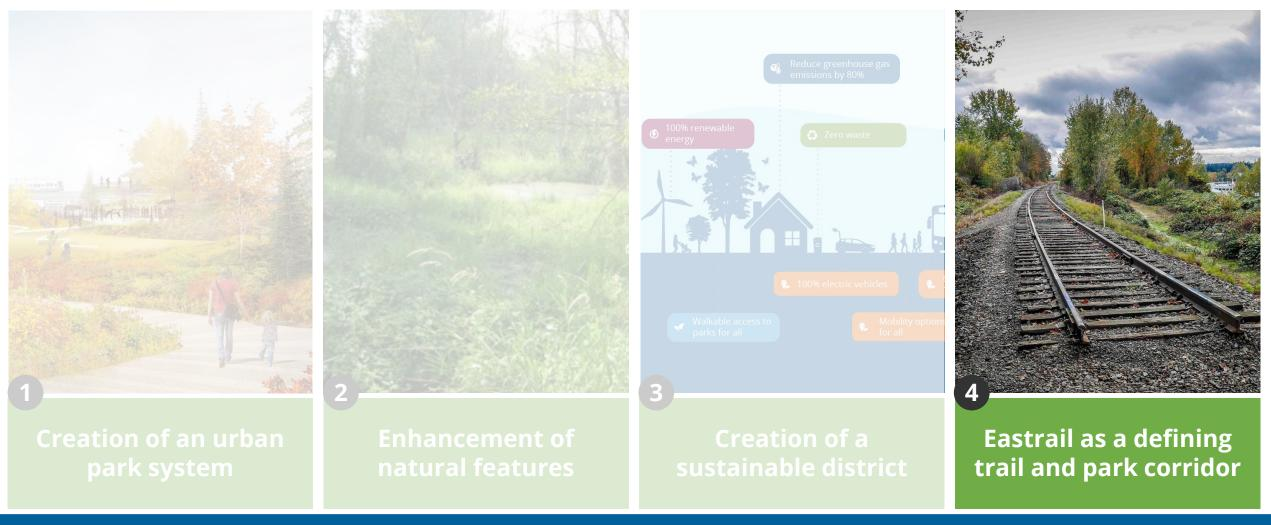
Reduce greenhouse gas emissions by 80%

Potential Implementation Tools

- Sustainability certification incentives
- Green building and innovative site development incentives
- Parking reductions
- On-site bike and transit commuter facilities
- Public-private partnerships
- City programs & initiatives
- Building & energy codes
- Interagency coordination

Land Use Code Tools Non-Land Use Code Tools








KEY POLICY MOVE Eastrail as a defining trail and park corridor

Draft policies support the vision by

- Supporting the integration of open space and transportation uses within the Eastrail corridor
- Responding to the unique character of Eastrail within the Wilburton TOD
- Providing opportunities for adjacent development to integrate with and facilitate access to Eastrail
- Establishing priorities as to how Eastrail interacts with the local street and land use pattern in order to create a pedestrian-oriented experience





KEY POLICY MOVE Eastrail as a defining trail and park corridor

Draft policies support the vision by

- Supporting the integration of open space and transportation uses within the Eastrail corridor
- Responding to the unique character of Eastrail within the Wilburton TOD
- Providing opportunities for adjacent development to integrate with and facilitate access to Eastrail
- Establishing priorities as to how Eastrail interacts with the local street and land use pattern in order to create a pedestrian-oriented experience

Potential Implementation Tools

- Landscape standards
- Design guidelines
- Density and dimensional standards (setbacks, building modulation)
- Eastrail access easements and dedications
- Capital investments
- Strategic site acquisitions
- Interagency coordination

Land Use Code Tools Non-Land Use Code Tools







| | May 24, 2023 | July 12, 2023 | July 26, 2023 | |
|---------------|--|--|---|--|
| Policy Focus | Open Space & Natural Systems | Cultural & Community Connections | Land Use & Urban Form | |
| Policy Topics | Environment Parks, Recreation, and Open Space Eastrail | Economic Development Arts & Culture Transportation Urban Design | Land Use Housing Urban Design Implementation | |



Next Steps

| | | | URBANLA | | |
|--|--|--|---------|--|--|
|--|--|--|---------|--|--|

| | July 12, 2023 |
|---------------|--|
| Policy Focus | Cultural & Community Connections |
| Policy Topics | Economic Development Arts & Culture Transportation Urban Design |

Review next set of draft
 Comprehensive Plan Amendments:
 Cultural & Community Connections

- 2. Revise draft *Open Space & Natural Systems* policies based on tonight's direction
- 3. Full draft CPA and Recommendation to PC in Fall 2023



Direction

Do draft policies provide adequate direction to achieve the Wilburton TOD vision, including land use regulations and other implementation tools?



WILBURTON VISION IMPLEMENTATION




Thank you!

Janet Shull, *Community Development* Justin Panganiban, *Community Development*



For more information, please visit: <u>BellevueWA.gov/Wilburton-Vision</u> or email: <u>WilburtonVision@bellevuewa.gov</u>



WILBURTON VISION IMPLEMENTATION

