

Wilburton Vision Implementation

Janet Shull, *Community Development* Justin Panganiban, *Community Development*


Planning Commission July 12, 2023



Direction

Draft Comprehensive Plan Amendments (CPAs) on *Cultural & Community Connections*

Do draft policies provide adequate direction to achieve the Wilburton TOD vision, including land use regulations and other implementation tools?




WILBURTON VISION IMPLEMENTATION



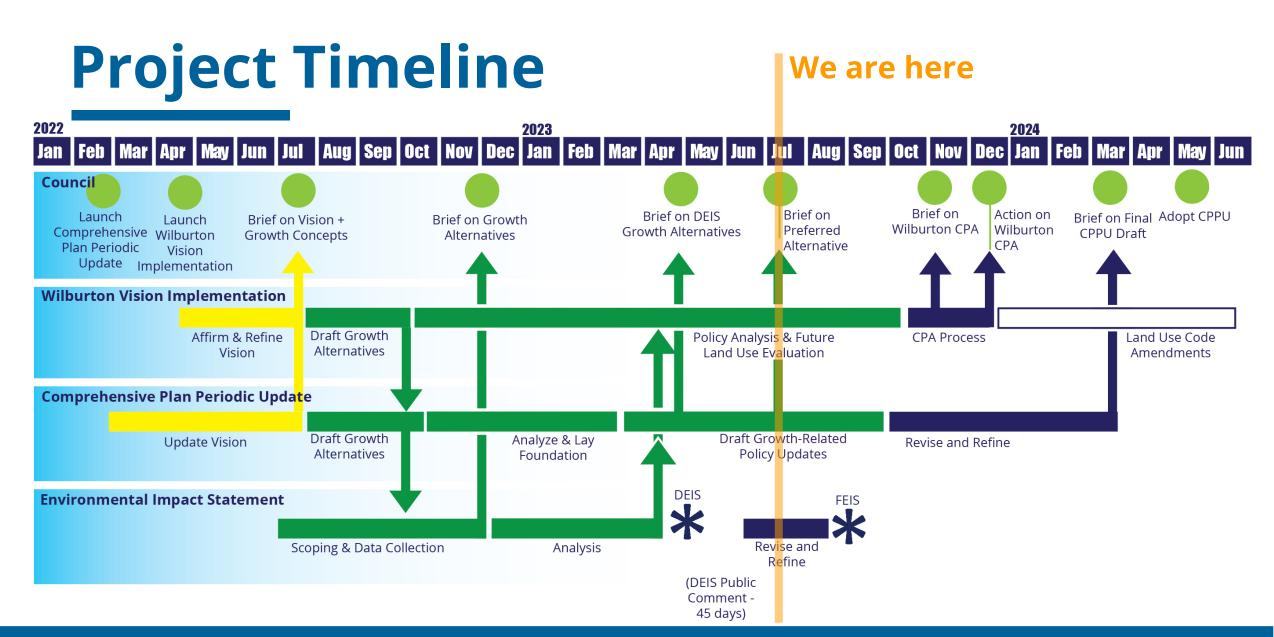


- 1. Background & Recap of Previous Direction
- 2. Comprehensive Plan Amendments: *Cultural & Community Connections*

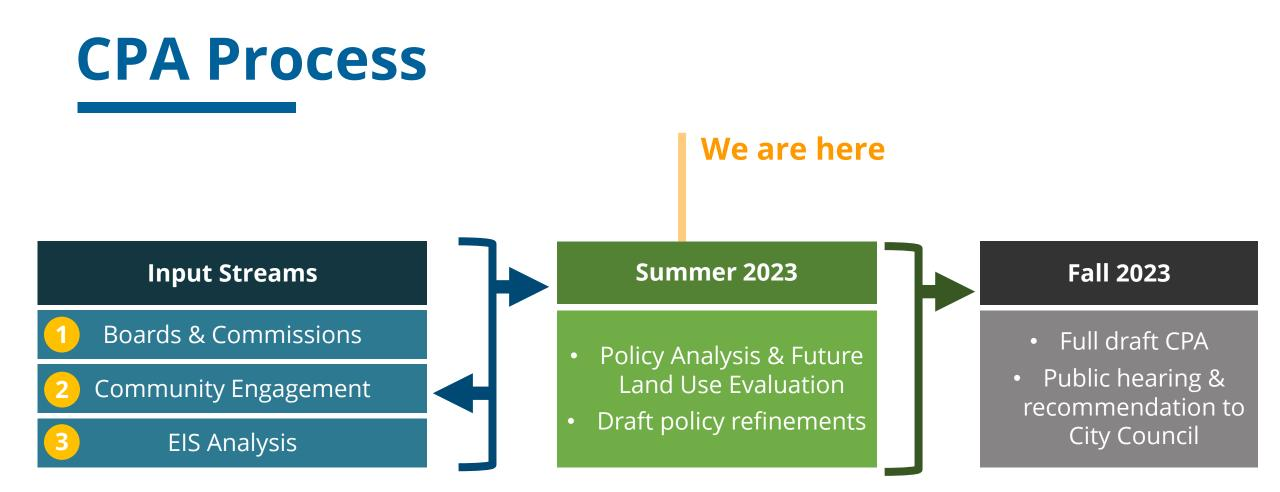


WILBURTON VISION IMPLEMENTATION











2018 Citizen Advisory Committee Vision & 2022 Council Direction

Per Council direction on 4/25/22, using 2018 vision as the baseline for implementation work through CPA and LUCA



Wilburton Commercial Area Study (2018)



Wilburton TOD Vision

• Next urban, trail- and transit-oriented mixed-use community

- Anchored by Downtown Bellevue and Interstate 405 to the west and residential neighborhoods and large city parks to the east
- Contributes to the health, diversity, and equity
- Centered around light rail, Eastrail, and the Grand Connection as gateways
- Fine-grained network of multimodal connections, vibrant street-level amenities, varied building forms, and active open spaces
- Sustainable development and land use patterns support natural and built environments



2023 Engagement

- Project information sheets mailed to nearly 900 residences and businesses
- Virtual Information Session attended by approximately 50 people
- Engagement with 30 youth around planning for Wilburton
- Updates to Boards & Commissions including Youth Link, Bellevue Diversity Advisory Network (BDAN) and Bellevue Network on Aging (BNOA)



Planning Commission Direction (3/22)

For developing draft policies:

- Flexibility in the framing of policies and land uses
- Evaluation of tradeoffs when prioritizing policy guidance
- Emphasis on multimodal accessibility and safety
- Balance between development and open space goals



Planning Commission Direction (5/24)

For Open Space & Natural Systems policies:

- Ensure the right incentives to achieve the vision
- Consider wildlife corridors as part of the connectivity network
- Consider wayfinding that is sensitive to and celebratory of cultural diversity
- Eastrail and Lake Bellevue as community assets



May 24, 2023

Open Space & Natural Systems

- Environment
- Parks, Recreation, and Open Space
- Eastrail



2023 Engagement: Policy Discussions

Parks & Community Services Board

Feedback:

- Clarity around open space incentives and requirements
- Clarify "public access" for Lake Bellevue
- Provide specific references to Bellevue Botanical Garden
- Emphasize Eastrail as a linear park

Transportation Commission

- Draft transportation policies shared on 6/8
- Staff seeking recommendation on draft transportation policies on 7/13




Focus Areas + Policy Road Map

	May 24, 2023	July 12, 2023	July 26, 2023
Policy Focus	Open Space & Natural Systems	Cultural & Community Connections	Future Land Use
Policy Topics	 Environment Parks, Recreation, and Open Space Eastrail 	 Economic Development Arts & Culture Transportation Urban Design 	Land UseHousingImplementation



Key Policy Moves Policies are intended to provide guidance on:





Implementation Tools

Tools within the Land Use Code

Land Uses

Site Organization

Density/Dimensional Standards

Design Standards/Guidelines

Landscaping/Trees

Incentives

and others . . .

Tools outside the Land Use Code

Public-Private Partnerships

Other Plans & Programs

Other City Codes

Capital Improvements

Interagency Coordination


Financing Mechanisms

and others . . .



Key Policy Moves

Policies are intended to provide guidance on:





KEY POLICY MOVE Cultivating an active, vibrant identity

Draft policies support the vision by

- Recognizing and celebrating diverse communities
- Identifying different ways to activate buildings, streets, and open spaces
- Promoting a high-quality pedestrian environment
- Enhancing placemaking opportunities along the Eastrail and Grand Connection





KEY POLICY MOVE Cultivating an active, vibrant identity

Draft policies support the vision by

- Recognizing and celebrating diverse communities
- Identifying different ways to activate buildings, streets, and open spaces
- Promoting a high-quality pedestrian environment
- Enhancing placemaking opportunities along the Eastrail and Grand Connection

Potential Implementation Tools


- Design standards/guidelines (frontage activation, façade modulation, entries)
- Landscaping
- Public art
- City programs & initiatives
- Public-private partnerships

Land Use Code Tools Non-Land Use Code Tools

Interagency coordination



Key Policy Moves Policies are intended to provide guidance on:





KEY POLICY MOVE Fostering a unique mix of businesses

Draft policies support the vision by

- Accommodating needs of existing and future businesses
- Providing opportunities for small businesses to thrive
- Emphasizing "third places" as spaces that connect and build community





KEY POLICY MOVE Fostering a unique mix of businesses

Draft policies support the vision by

- Accommodating needs of existing and future businesses
- Providing opportunities for small businesses to thrive
- Emphasizing "third places" as spaces that connect and build community

Potential Implementation Tools

- Permitted use tables
- Density and dimensional standards (floorplate size, setbacks)
- Design standards/guidelines

Land Use Code Tools Non-Land Use Code Tools

City programs & initiatives



Key Policy Moves

Policies are intended to provide guidance on:





KEY POLICY MOVE Multimodal connections to and through Wilburton

Draft policies support the vision by

- Identifying connections and improvements needed to support all travel modes
- Supporting and expanding active transportation uses, such as walking and biking
- Supporting different access needs for future development, Eastrail and Grand Connection users, etc.





KEY POLICY MOVE Multimodal connections to and through Wilburton

Draft policies support the vision by

- Identifying connections and improvements needed to support all travel modes
- Supporting and expanding active transportation uses, such as walking and biking
- Supporting different access needs for future development, Eastrail and Grand Connection users, etc.


Potential Implementation Tools

- Street and pedestrian circulation standards
- On-site circulation
- Block size and length
- Landscaping
- Transportation code
- Capital improvements
- Interagency coordination

Land Use Code Tools Non-Land Use Code Tools



Key Policy Moves Policies are intended to provide guidance on:





Direction

Do draft policies provide adequate direction to achieve the Wilburton TOD vision, including land use regulations and other implementation tools?



WILBURTON VISION IMPLEMENTATION







	May 24, 2023	July 12, 2023	July 26, 2023
Policy Focus	Open Space & Natural Systems	Cultural & Community Connections	Future Land Use
Policy Topics	 Environment Parks, Recreation, and Open Space Eastrail 	 Economic Development Arts & Culture Transportation Urban Design 	Land UseHousingImplementation




Thank you!

Janet Shull, *Community Development* Justin Panganiban, *Community Development*



For more information, please visit: <u>BellevueWA.gov/Wilburton-Vision</u> or email: <u>WilburtonVision@bellevuewa.gov</u>



WILBURTON VISION IMPLEMENTATION

