2018 Annual Comprehensive Plan Amendments Threshold Review Recommendations

City Council Extended Study Session July 23, 2018

2018 Annual Comprehensive Plan Amendments Threshold Review

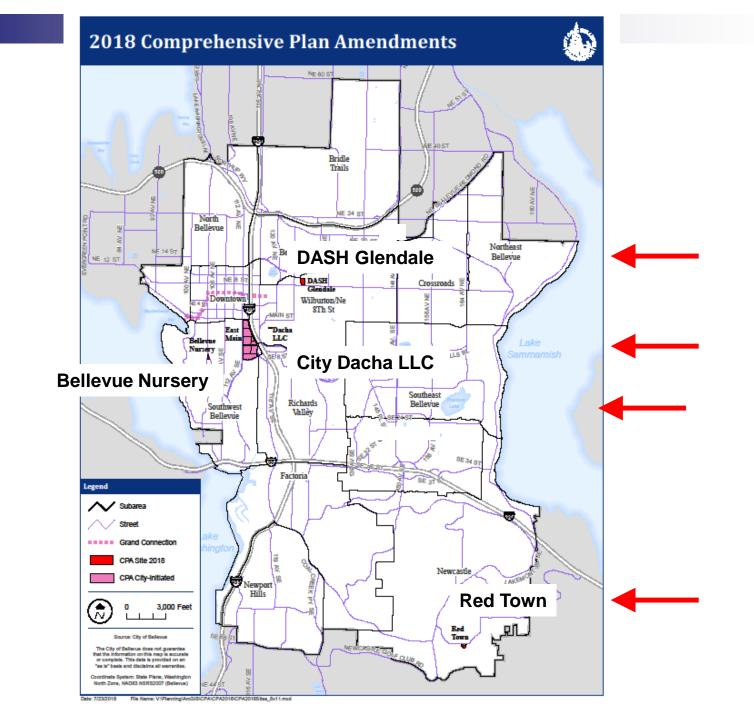
City Council tonight:

- Review Planning Commission recommendations under LUC <u>20.30I.140</u>.
- Determine which amendment proposals to include in the Annual Comprehensive Plan Amendment Work Program.
- Refer proposals in the Work Program back to the Planning Commission for Final Review.

2018 Annual Comprehensive Plan Amendments Threshold Review

Early and Continuous Public Engagement

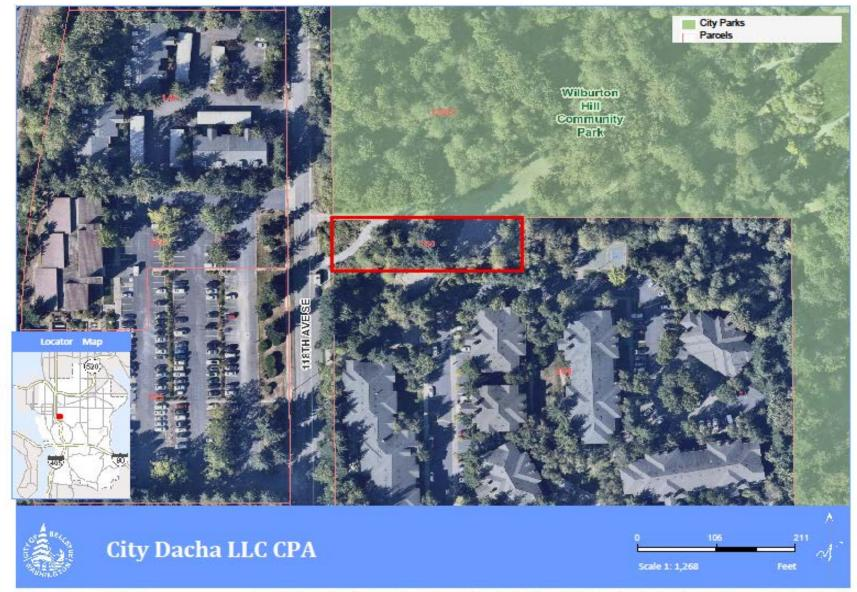
- Planning Commission study and public hearings on Threshold Review proposals (February-June)
- City Council establishing work program (July)
- Planning Commission study and public hearings on Final Review amendments (August-November)



2018 Annual Comprehensive Plan Amendments Threshold Review

Proposed Amendment	Site-specific Proposal and Subarea	Planning Commission Recommendation
City Dacha LLC 17-131046-AC	Proposed site-specific map change of 0.43 acres from Public/ Single Family-Low (P/SF-L) to Multifamily-Medium (MF-M) 160 118 th Ave SE Wilburton	Include in 2018 work program
Bellevue Nursery 18-103877-AC	Proposed site-specific map change of 0.53 acres from Single Family High (SF-H) to Neighborhood Business (NB) 842 104 th Ave SE Southwest Bellevue	Include in 2018 work program
Red Town 18-103926-AC	Proposed site-specific map change of 1.56 acres from Single Family-Medium (SF-M) to Single Family-Urban Residential (SF-UR) 16425 SE Cougar Mountain Way Newcastle	Include in 2018 work program
DASH Glendale 18-103949-AC	Proposed site-specific map change of 7.5 acres from Multifamily-Medium (MF-M) to Neighborhood Mixed Use (NMU) 12600 NE 8 th St Wilburton	Include an expanded site proposal in the Wilburton Study Implementation

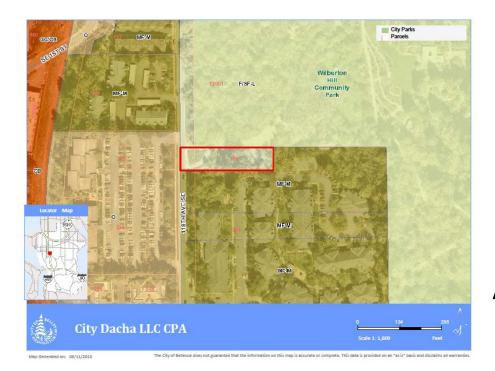
City Dacha LLC



Map Generated on: 02/20/2018



Map Generated on: 05/11/2018



City Dacha LLC

Planning Commission Recommendation

Approve for Work Program

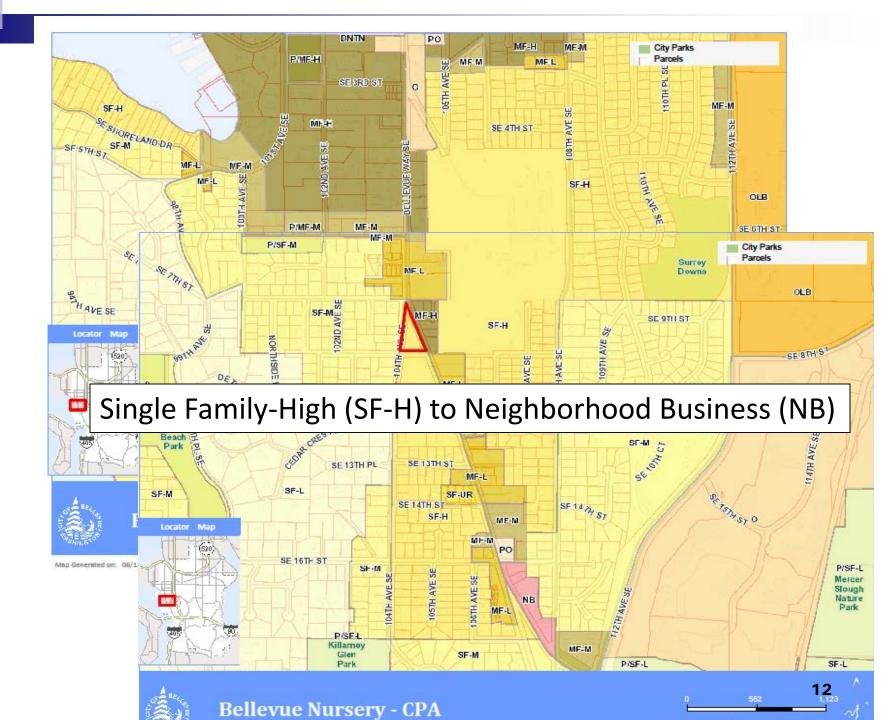
Consistent with Threshold Review Decision Criteria

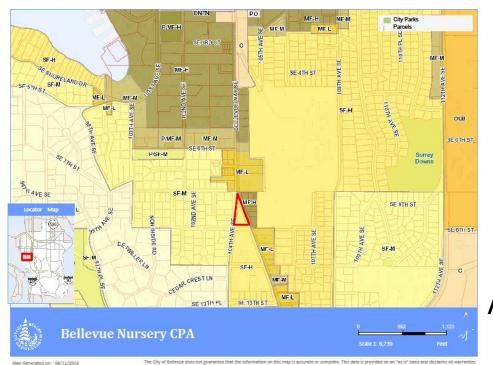
Addresses significantly changed conditions since the last time the pertinent Comprehensive Plan map or text was amended

Bellevue Nursery



Map Generated on: 02/20/2018





Bellevue Nursery

Planning Commission Recommendation

Approve for Work Program

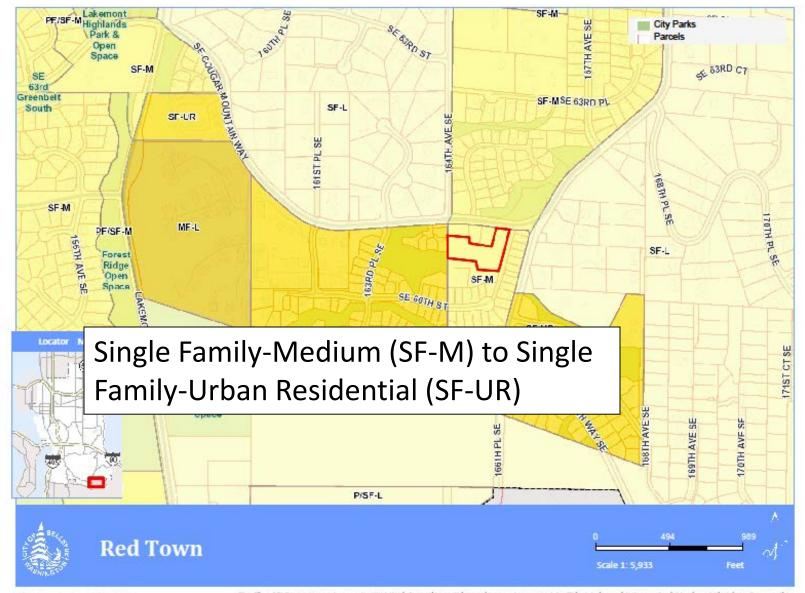
Consistent with Threshold Review Decision Criteria

Addresses significantly changed conditions since the last time the pertinent Comprehensive Plan map or text was amended

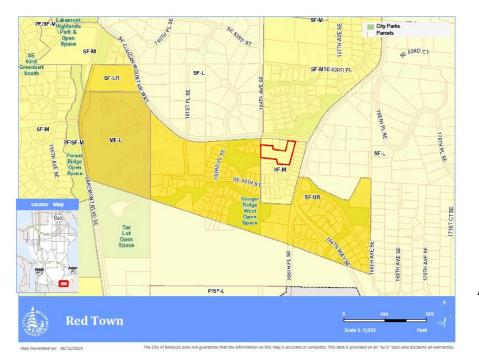
Red Town



Map Generated on: 02/20/2018



Map Generated on: 06/12/2018



Red Town

Planning Commission Recommendation

Approve for Work Program

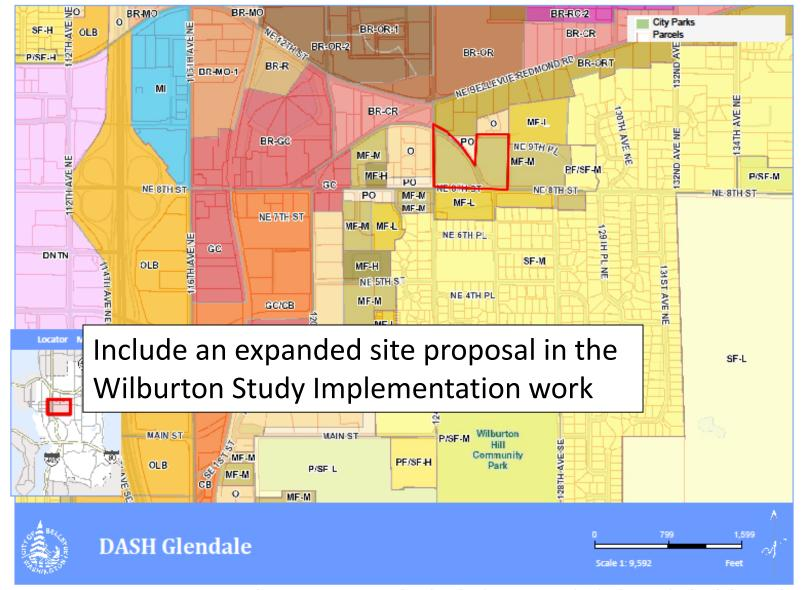
Consistent with Threshold Review Decision Criteria

Demonstrated significantly changed conditions on the subject property or its surrounding area where such change has implications that need to be addressed for the Plan to function as an integrated whole

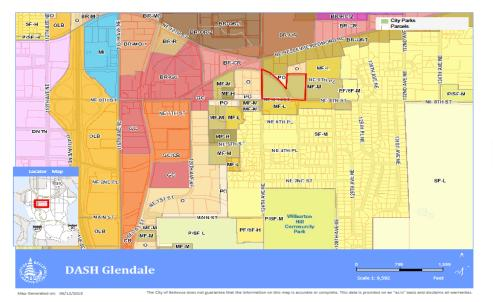
DASH Glendale



Map Generated on: 05/22/2018



Map Generated on: 06/12/2018



DASH Glendale

Planning Commission Recommendation

- Include the proposal as part of the approved Wilburton Study Area work program implementation using the Wilburton Citizen Advisory Committee Study work program Land Use Preferred Framework.
- Direct Wilburton Study policy, code, and zoning implementation work to establish land use and densities for the site consistent with CAC vision and principles.

2018 Annual Comprehensive Plan Amendments Threshold Review Recommendations

City Council Extended Study Session July 23, 2018