2014 Annual Comprehensive Plan Amendments Final Review Planning Commission recommendation

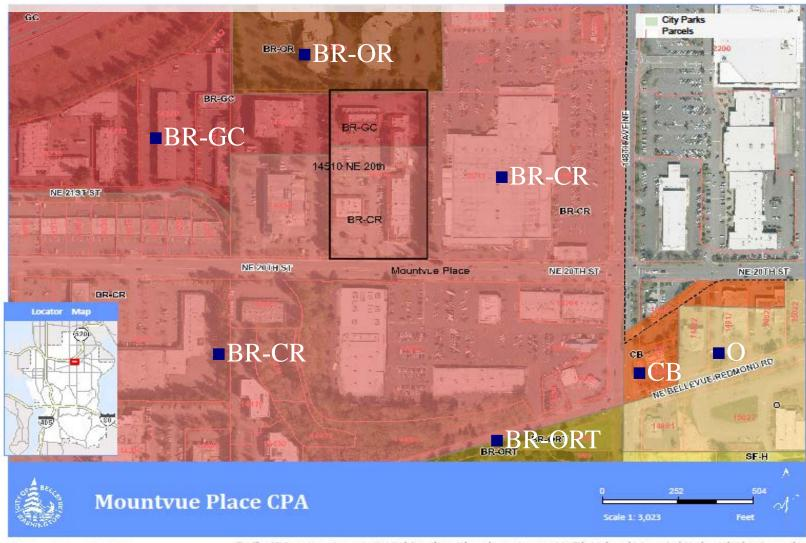
Bellevue City Council Study Session December 1, 2014

2014 Annual Comprehensive Plan Amendments (CPA) Final Review

An Overview of the two-part CPA review process

- Part 1. Threshold Review
 - Two privately initiated site-specific applications this year
 - Mountvue Place advanced without expansion of geographic scope
- Part 2. Final Review —Tonight's Focus
 - Subject to Land Use Code decision criteria
 - Planning Commission holds a public hearing and recommends to Council
 - Council action (December 8) on whether to adopt
- Hear from Planning Commission and staff tonight

Mountvue Place CPA



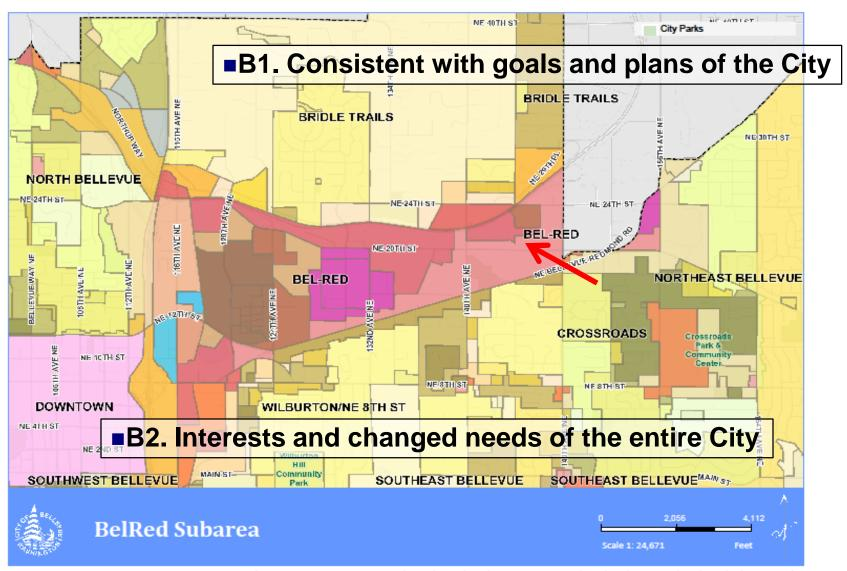
Map Generated on: 03/10/2014

The City of Bellevue does not guarantee that the information on this map is accurate or complete. This data is provided on an "as is" basis and disclaims all warranties.



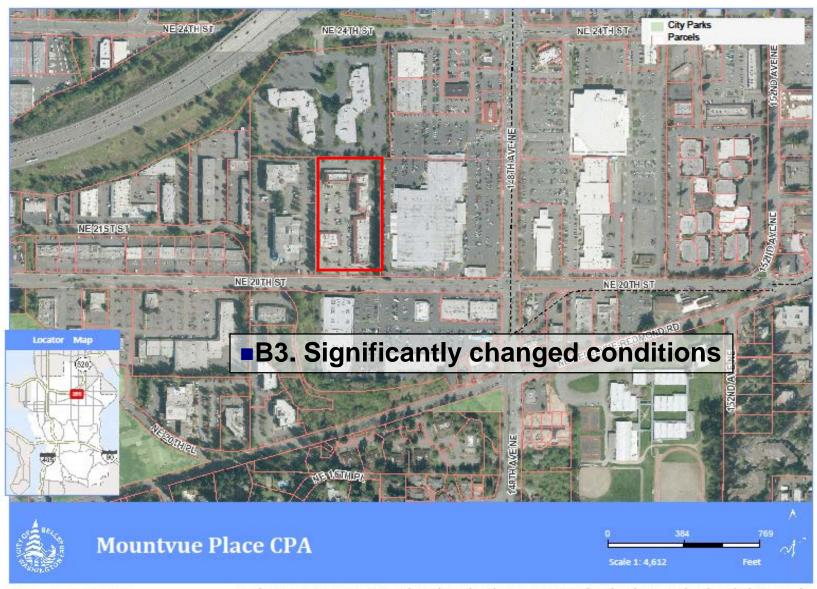
Planning Commission Recommendation and Transmittal

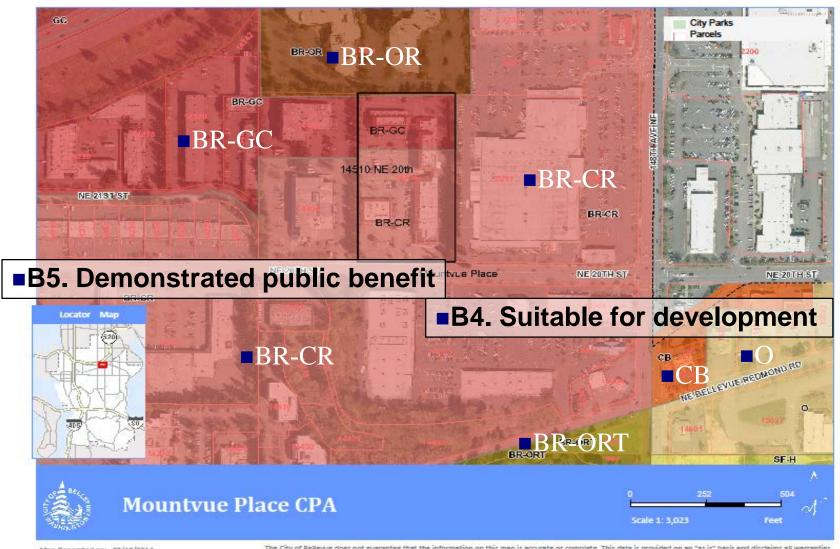
- □ Voted unanimously to **Approve the Mountvue Place** site-specific Comprehensive Plan Amendment (CPA) to change the map designation on a 4.67-acre site at 14510 NE 20th Street from BelRed Commercial-Residential (BR-CR) and BelRed General Commercial (BR-GC) to all BelRed Commercial-Residential.
- □ The application met the Final Review Decision Criteria for a CPA under the Land Use Code at 20.30I.150:



Map Generated on: 11/12/2014

The City of Bellevue does not guarantee that the information on this map is accurate or complete. This data is provided on an "as is" basis and disclaims all warranties.





Map Generated on: 03/10/2014

The City of Bellevue does not guarantee that the information on this map is accurate or complete. This data is provided on an "as is" basis and disclaims all warranties.

2014 Annual Comprehensive Plan Amendments Final Review Planning Commission recommendation

Bellevue City Council Study Session December 1, 2014