

2022 Parks & Open Space **System Plan Update**


PLANNING COMMISION

October 13, 2021



RYAN WALKER Planner


Department Mission







We build a healthy community through an integrated system of exceptional parks, natural areas, recreation, arts and culture, and a broad base of community services.


Guiding Principles














City of Bellevue Comprehensive Plan

Parks & Open Space System Plan Department Strategic Plan Recreation Program Plan Human Services Needs Update Department Diversity Strategic Plan

What is the Parks and Open Space System Plan?

- ~20-year plan, updated every 6 years
- Long-range guidance for acquisition, development, and enhancement
- Holds the big ideas
- Required for accreditation and some grants





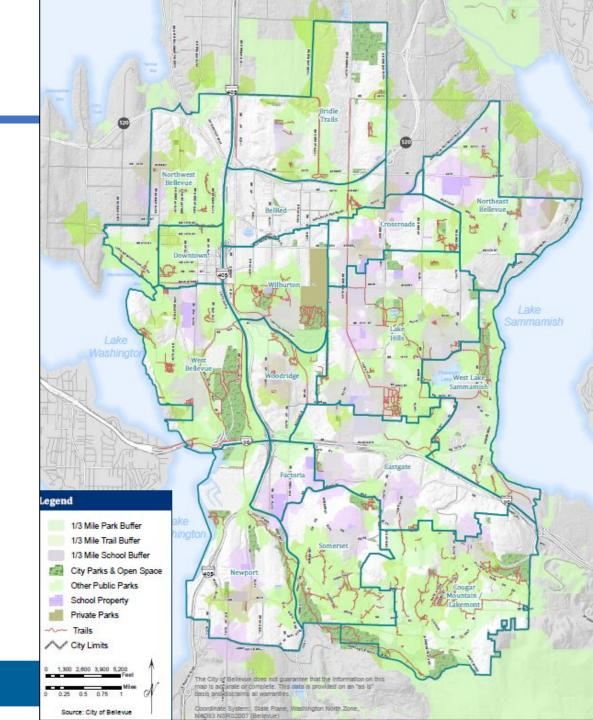
Focus Areas

- Open Space, Greenways, Wildlife Corridors, & Trails
- Park Facilities
- Active Recreation Facilities
- Urban Park Systems
- Waterfront Access
- Partnership Opportunities
- Historic, Cultural, & Art Resources



Key Elements

- Community profile
- System inventory
- Policy framework
- Level of service analysis
- Capital project objectives
- Management and maintenance
- Funding strategy
- Public involvement





Public Involvement

- Statistically valid resident survey
- Open park user survey
- Public hearing/meetings
- Presentations
- Web sites, social media
- Email, newsletters

Home » Input for Parks and Open Spaces!

Input for Parks and Open Spaces!









Many of the Bellevue parks and trails we use and treasure today started as ideas in the parks plan! The parks plan provides guidance on all aspects of the parks, trails, and open space system throughout Bellevue, including areas for recreation and play, undeveloped spaces for exploring the natural world, trails that connect communities, and more. The parks plan provides direction specifically on the acquisition, development, and management of parks and open space.

- . What do you like about the parks system and what might you like to see more of?
- How can we provide safer and expanded access to parks and trails?
- What can be done to ensure that we are reaching all populations in Bellevue?

Please take 5 minutes and share your input for the Parks and Open Space System plan! The survey will be available through November 8th. It is available in Chinese (simplified and traditional), English, Korean, Russian, Spanish, and Vietnamese.



PARKS AND OPEN SPACE SYSTEM SURVEY

Bellevue

IDEAS

















Spring 2021

Project initiated and scoping completed



Summer 2021

Initial meetings with Parks & Community Services Board; parks and open space inventory



Fall 2021



(A) Imajobox



Important Links

Key Dates

Open Spaces October 07 2021

Who's Listening

Ryan Walker

Documents

Parks and Community Services

Email rwalker@bellevuewa.gov

Phone 425-452-4280

Neighborhood Leadership Gathering: Parks and

2016 Parks and Open Space System

Parks and Open Space System Map


Park Plan Capital Projects Map 2016

Park Plan 1/3 Mile Access Map 2016

Parks and Open Spaces System Plan







Core Public Questions

What do you like about the parks system and what might you like to see added or improved?

How can access to parks and open space be expanded and made safer?

How could we make parks more welcoming for people of all ages, abilities, and backgrounds?






Project Timeline







Northeast gateway, circle completion, Inspiration Playground expansion



Meydenbauer Bay Park Phase 1 construction and Phase 2 Plan



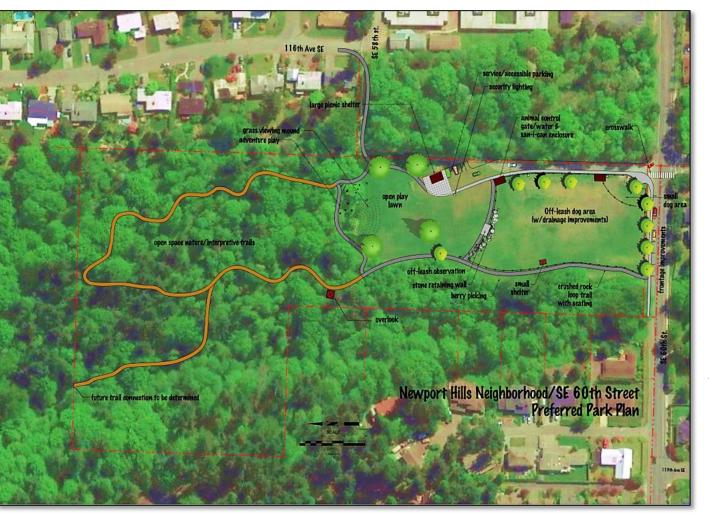




Surrey Downs Park development

Bridle Trails 140th Ave. Park planning





Bellevue Aquatic Center Feasibility Study Update June 2020



Acquisition of park property:

Lake Sammamish neighborhood park, Mercer Slough addition, and Newport Hills neighborhood park addition



Streetscapes Management



Facilities enhancement and renovation. Many projects each year.



Discussion & Questions

Ryan Walker, rwalker@bellevuewa.gov, 425-452-4280